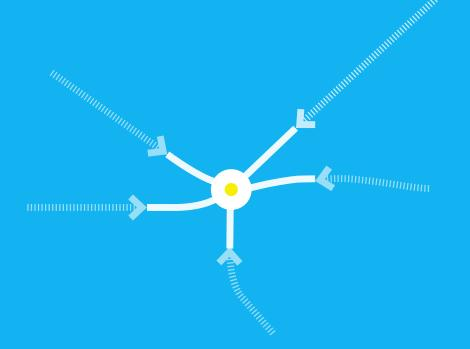
## **CREATING A MAGNET**

Scheme B is inspired by the unique landscapes of water of the region of Syracuse, its history and elements:

ONONDAGA LAKE SALT GLACIERS TECTONICS OF GLACIERS UNCOVERED LAYERS OF SEDIMENTS

At a different scale there is one additional landscape of water that has informed the design of Scheme B: The memory of water represented by the old fountain at Leavenworth Circle.

Scheme B presents a space founded in the memory of water envisioned to be a city scale magnet and a place for community interaction.



I. CONSERVANCY 2. MEMORY OF WATER GARDEN 3. LAWN WEDGE 4. ESPLANADE **5. SEASONAL COLOR GARDEN 6. INTERACTIVE DIGITAL FOUNTAIN** 7. PUBLIC ART - EMERGING ORDER 8. GARDEN OF RAIN 9. PROTECTED INTERSECTION **10. COMPLETE STREETS II. SIDEWALKS 12. PROTECTED BIKE LANE 13. STREET TREES 14. BIO-SWALES** 

•

0

200



**| 0**;

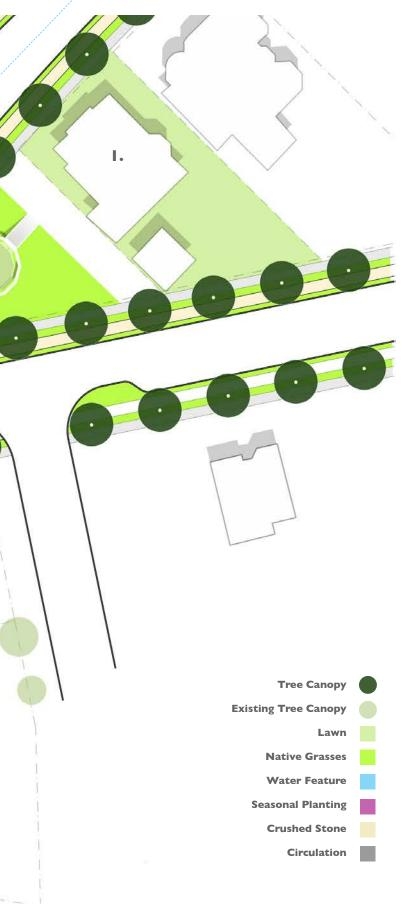
tallman st.

14.

11.


9.

2.



## **Scheme B - The MAGNET** Conceptual Design - Plan View

## **CREATING A MAGNET**



nomad.studio




LARGE VERSATILE OPEN SPACE



**INTERACTIVE FOUNTAIN** 



LAND ART



RAIN GARDEN



SEASONAL PLANTING



SEATING AREAS



**COMPLETE STREETS** 



